New Hampshire Division of Historical ResourcesFeatures/Photos Survey Area 5Page 1 of 9AREA FORMAREA NAME: WHITE MOUNTAIN RAILROADZMT-WMRR ADDENDUM HDC 2019

## TABLE OF OBSERVED FEATURES SURVEY AREA 5 PROFILE HOUSE BRANCH MUCHMORE ROAD, BETHLEHEM TO US ROUTE 3, BETHLEHEM

Feature Name	Mile Post	Town	NR	Photo No. (s)	Date	Notes
ROW/Profile Recreational Trail start at Muchmore Rd.	*	Bethlehem	N/C	1	?	ROW is mowed grass trail with no evidence of railroad resources for 1400' to Trudeau Rd. crossing. *Mileposts unknown.
ROW/Profile Recreational Trail crossing Trudeau Rd.	*	Bethlehem	N/C	2	?	Grassed trail.
Bridge No. 222a over unnamed stream	*	Bethlehem	С	3	?	Wood stringer on split fieldstone abutments, 3' span. ~500' south of Trudeau Rd.
ROW	*	Bethlehem	N/C	4	?	Character of ROW ~ 2700' south of Trudeau Rd.
Bridge No. 222b over unnamed stream	*	Bethlehem	N/C	5	?	Rebuilt wood stringer on split fieldstone abutments, ~4' span. ~2750' south of Trudeau Rd. Lack of integrity.
Bridge No. 222c over unnamed stream	*	Bethlehem	N/C	6	?	Rebuilt wood stringer on split fieldstone abutments, ~5' span ~3100' south of Trudeau Rd. Lack of integrity.
Bridge No. 222 over unnamed stream	*	Bethlehem	N/C	7	?	Rebuilt wood stringer on rebuilt split fieldstone abutments, ~8' span ~3350' south of Trudeau Rd. Integrity compromised.
ROW	*	Bethlehem	С	8	?	Character of ROW ~7500' south of Trudeau Rd. Straight, level, substantially raised railbed makes this identifiable as a railbed to most observers.
Beaver Brook Bridge, Profile Recreational Trail	*	Bethlehem	N/C	9	?	New trail bridge.
ROW	*	Bethlehem	N/C	10	?	Character of ROW 700' north of US 3.
ROW crossing US 3	*	Bethlehem	N/C	11	?	No evidence of railroad resources.

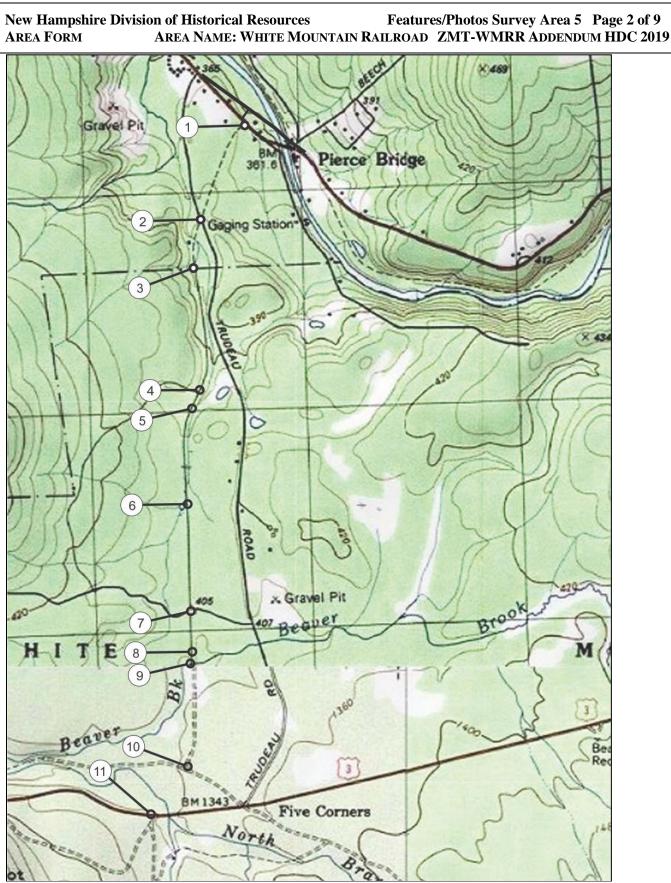



PHOTO KEY: Survey Area 5, Map 1. Pierce Bridge to US 3 Bethlehem.

New Hampshire Division of Historical ResourcesFeatures/Photos Survey Area 5Page 3 of 9AREA FORMAREA NAME: WHITE MOUNTAIN RAILROADZMT-WMRR ADDENDUM HDC 2019

## PHOTOGRAPHS SURVEY AREA 5 PROFILE HOUSE BRANCH MUCHMORE ROAD, BETHLEHEM TO US ROUTE 3, BETHLEHEM

New Hampshire Division of Historical ResourcesFeatures/Photos Survey Area 5Page 4 of 9AREA FORMAREA NAME: WHITE MOUNTAIN RAILROADZMT-WMRR ADDENDUM HDC 2019



New Hampshire Division of Historical ResourcesFeatures/Photos Survey Area 5Page 5 of 9AREA FORMAREA NAME: WHITE MOUNTAIN RAILROADZMT-WMRR ADDENDUM HDC 2019





Photo ID #: S5\_1448 Direction: S Date: 7/18/2019 Image stored at: HDC

New Hampshire Division of Historical ResourcesFeatures/Photos Survey Area 5Page 6 of 9AREA FORMAREA NAME: WHITE MOUNTAIN RAILROADZMT-WMRR ADDENDUM HDC 2019



New Hampshire Division of Historical ResourcesFeatures/Photos Survey Area 5Page 7 of 9AREA FORMAREA NAME: WHITE MOUNTAIN RAILROADZMT-WMRR ADDENDUM HDC 2019



New Hampshire Division of Historical ResourcesFeatures/Photos Survey Area 5Page 8 of 9AREA FORMAREA NAME: WHITE MOUNTAIN RAILROADZMT-WMRR ADDENDUM HDC 2019



New Hampshire Division of Historical ResourcesFeatures/Photos Survey Area 5Page 9 of 9AREA FORMAREA NAME: WHITE MOUNTAIN RAILROADZMT-WMRR ADDENDUM HDC 2019

